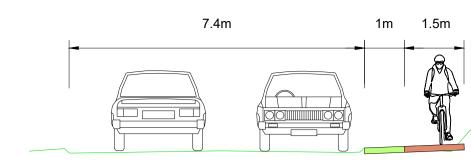
11.1m 0.5m 3.5m

PROPOSED CROSS SECTION

PROPOSED CROSS SECTION



1. ALL DIMENSIONS ARE IN METRES UNLESS STATED OTHERWISE. 2. DO NOT SCALE FROM THIS DRAWING.

3. THE INFORMATION ON THIS DRAWING IS INDICATIVE AND SHOULD NOT BE USED FOR

CONSTRUCTION. 4. DRAWING TO BE READ IN CONJUNCTION WITH THE GENERAL ARRANGEMENT DRAWINGS 30227098-ARC-GEN-ZZ-DR-HE-00001-00008.

DE401 - SHARED PEDESTRIAN AND CYCLE TRACK BUFFER STRIP (SOFT VERGE) BUFFER STRIP (HARD VERGE) DE101 - PEDESTRIAN FOOTWAY

DE313 - CYCLE TRACK ——— EXISTING LEVELS

Rev Date Description

Blaenau Gwent

Abertillery to Brynmawr **Active Travel**

ARCADIS

Registered office: Coordinating office: 80 Fenchurch 80 Fenchurch Street

ABERTILLERY TO BRYNMAWR

ACTIVE TRAVEL

CROSS SECTIONS

SHEET 1 OF 2

London

EC3M 4BY

www.arcadis.com

London

EC3M 4BY

Tel: 44 (0)20 7812 2000

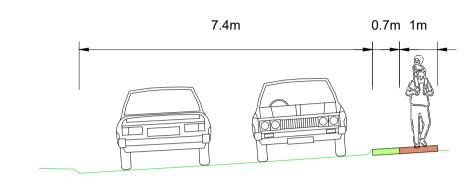
© Copyright reserved

Blaenau Gwent County

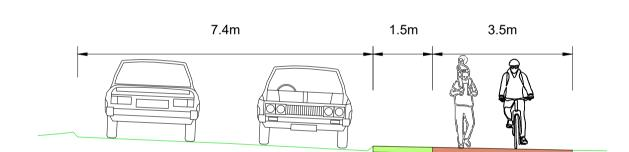
www.blaenau-gwent.gov.uk

Borough Council

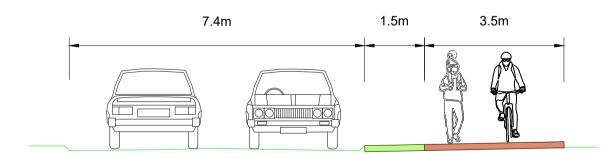
PROPOSED CROSS SECTION

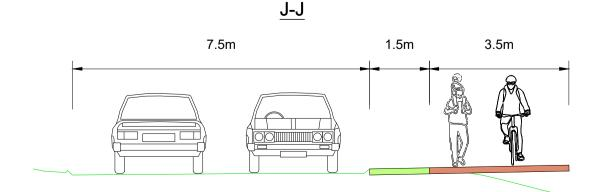


PROPOSED CROSS SECTION



PROPOSED CROSS SECTION





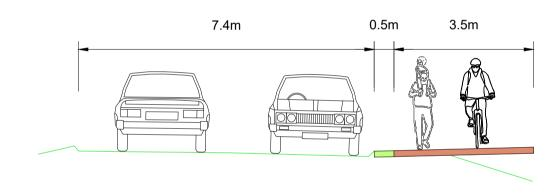
PROPOSED CROSS SECTION

0.5m

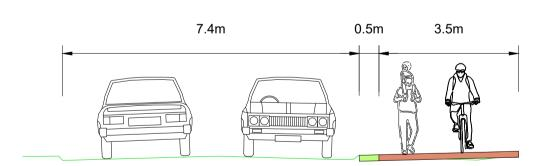
3.5m

4.9m

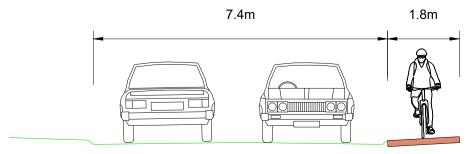
PROPOSED CROSS SECTION



PROPOSED CROSS SECTION D-D



PROPOSED CROSS SECTION



Print Date: 2024-11-07 15:02:11

PROPOSED CROSS SECTION



Suitable for Review and Comment

Public

30227098 - ARC - GEN -ZZ - DR - HE - 00009

C:\bms\arcadis-uk-09\dms72590\30227098-ARC-GEN-ZZ-DR-HE-00009.dwg